

RECORD OF LOCALITY TOUR

SITE INSPECTION NOTES		
Project:	McPhillamys Gold Project SSD-9505	
Date:	Sunday, 5 February 2023	
Time:	4.00pm – 6.00pm	
ATTENDEES		
Commissioners:	Dr Peter Williams	Panel Chair
	Ms Clare Sykes	
	Professor Neal Menzies	
Office of the IPC:	Jane Anderson	A/ Principal Case Manager
Applicant:	Nil	
Community Group Representatives:	Nil	

LOCATIONS AND KEY OBSERVATIONS

1) Blayney

- Blayney town centre
- Mid Western Highway

2) Kings Plains

- Walkom Road
- Mid Western Highway

3) West of Site

- Dungeon Road
- Vittoria Road to Mitchell Highway

4) East of Site

- Gardiners Road
- Vittoria State Forest
- Pounds Lane

5) Guyong Road

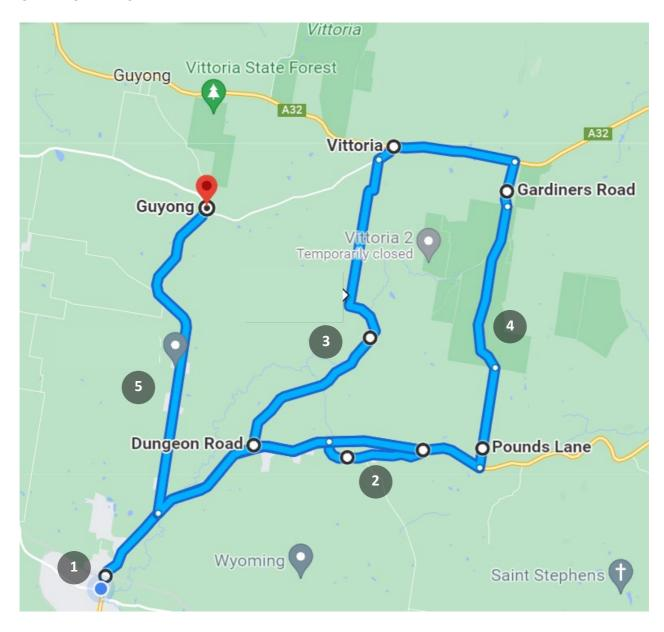
Other:

- Millthorpe
- Spring Hill
- Mitchell Highway



RECORD OF LOCALITY TOUR

SITE INSPECTION MAP





5 February 2023

Location 1

Blayney

No photographs recorded.

Location 2

Kings Plains

Walkom Road



View from Walkom Road, looking east



View from Walkom Road, looking north-east



5 February 2023

Location 3

West of Site


Dungeon Road



View from Dungeon Road, looking north



View from Dungeon Road, looking north-east



View from Dungeon Road, looking east towards the existing Site access



5 February 2023

Location 3

West of Site

Dungeon Road



View from Dungeon Road, looking north-west



View from Dungeon Road, looking north-east



View from Dungeon Road, looking south-east




5 February 2023

Location 3

West of Site

Dungeon Road



View from Dungeon Road, looking south-east



View from Dungeon Road, looking north



5 February 2023

Location 4

East of Site

Gardiners Road



View from Gardiners Road, looking south



View from Gardiners Road, looking south including view of Vittoria State Forest



View from Gardiners Road, looking west



5 February 2023

Location 4

East of Site

Gardiners Road and Pounds Lane



View from Gardiners Road, looking east



View from Gardiners Road, looking south towards Pounds Lane

Location 5

Guyong Road

No photographs recorded.