GOVERNMENT ARCHITECT NSW ADVICE

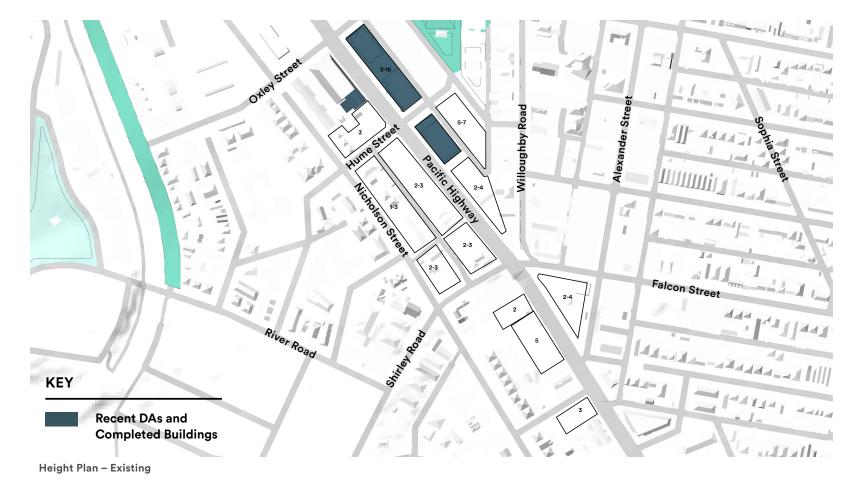
St Leonards and Crows Nest 2036 Plan

26 September 2018





Existing Context





Axonometric View - Existing

Draft St Leonards Crows Nest 2036 Plan



Height Plan - draft St Leonards Crows Nest 2036 Plan

Premise:

- 1. Manage overshadowing of zoned residential land not proposed for height changes
- 2. No additional overshadowing of residential zone land outside the precinct between 9am and 3pm at winter solstice.
- 3. No additional overshadowing of Willoughby Road between 11am and 2pm at winter solstice.
- 4. No additional overshadowing of Conservation Areas between 9am and 3pm at winter solstice.
- 5. No additional overshadowing of existing and proposed open spaces (hours vary depending on the type of the open space) at winter solstice.
- 6. Provide transition in heights between existing or proposed high rise buildings and areas not proposed for height changes.
- 7. Transition heights down towards the Five Ways intersection and Willoughby Road.



Axonometric View - draft St Leonards Crows Nest 2036 Plan

Test 1



Premise:

- 1. Manage overshadowing of zoned residential land not proposed for height changes south of the Pacific Highway. In Test 1 an assumption was made that 3 hours of solar access achieved in the afternoon was sufficient (consistent with North Sydney Council's existing DCP).
- 2. No additional overshadowing of residential zone land outside the precinct between 9am and 3pm at winter solstice.
- 3. No additional overshadowing of Willoughby Road between 11am and 2pm at winter solstice.
- 4. No additional overshadowing of Conservation Areas between 9am and 3pm at winter solstice.
- 5. No additional overshadowing of existing and proposed open spaces (hours vary depending on the type of the open space) at winter solstice.



Axonometric View - Test 1

Test 2



Height Plan - Test 2

Responding to the key solar controls from North Sydney DCP 2013

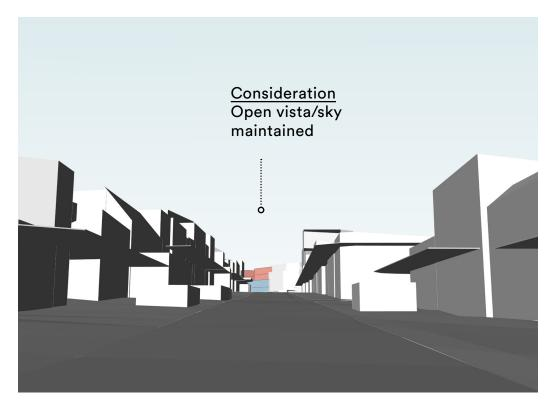
Premise:

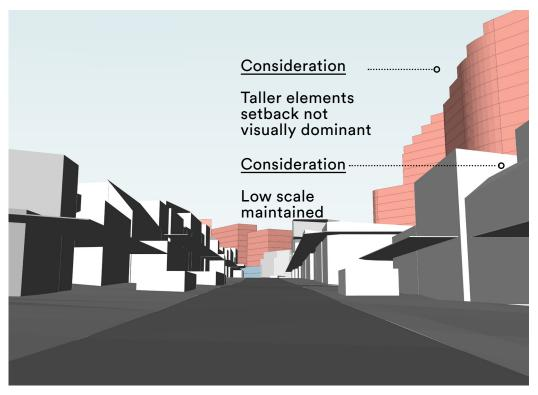
- 1. Manage overshadowing of residential zoned land not proposed for height changes south of the Pacific Highway. As per the approach taken in Test 1, in Test 2 an assumption that 3 hours of solar access achieved in the afternoon is sufficient was applied (consistent with North Sydney Council's existing DCP).
- 2. Manage overshadowing of residential zoned land not proposed for height changes east of Willoughby Road which incorporates the Heritage Conservation Areas. As per above, an assumption that 3 hours of solar access achieved in the morning is sufficient was applied (consistent with North Sydney Council's existing DCP).
- 3. No additional overshadowing of Zoned RE1 land (public open space) between 11.30am to 2.30pm at winter solstice (consistent with the North Sydney Council's existing DCP).

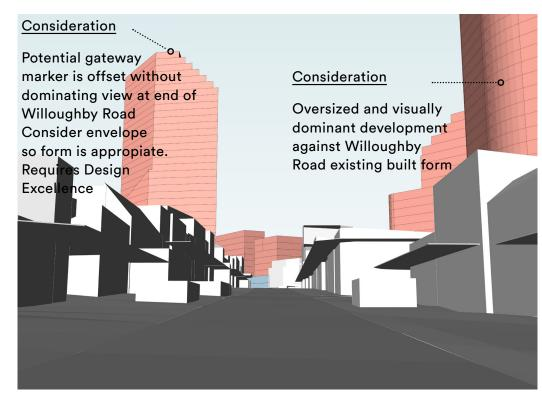


Axonometric View - Test 2

View of Willoughby Road at Ernest Place (from roadway)



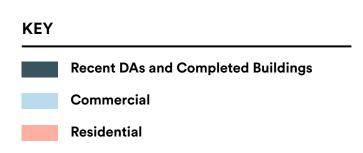




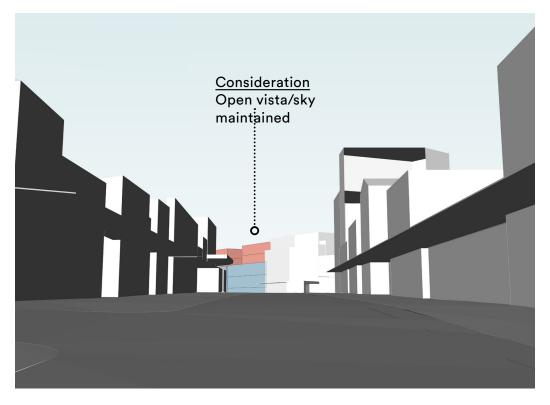
BASE CASE TEST 1 TEST 2

KEY PLAN

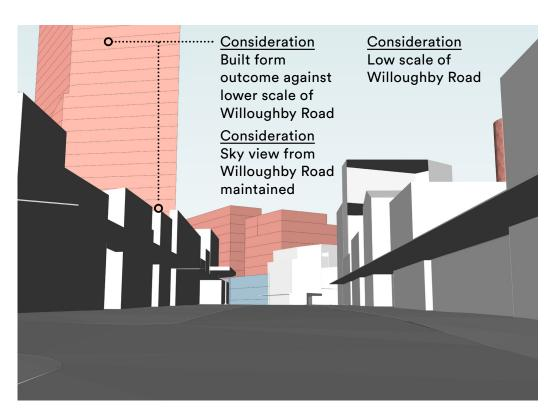




View of Willoughby Road at Burlington Street (from roadway)





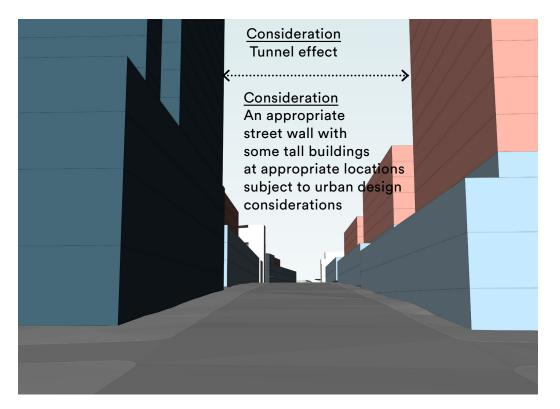


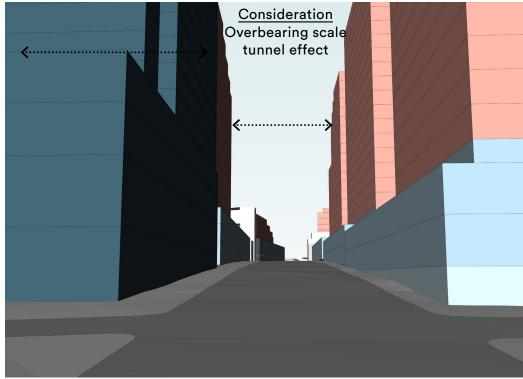
BASE CASE TEST 1

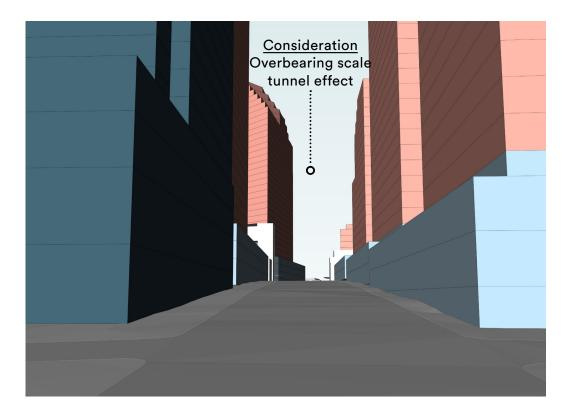


KEY PLAN

View of Pacific Highway at Hume Street (from roadway)



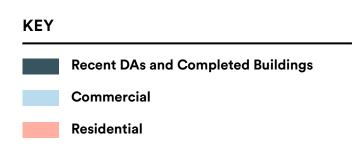




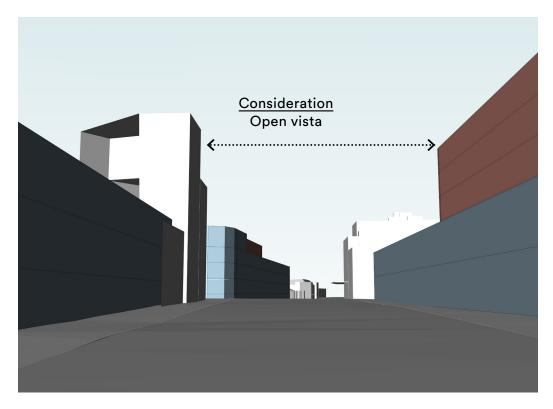
BASE CASE TEST 1 TEST 2

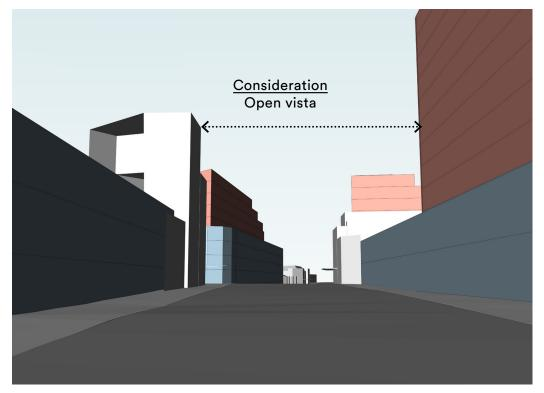
KEY PLAN

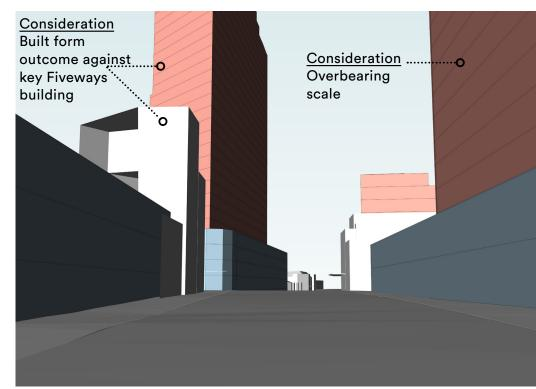




View of Pacific Highway at Nicholson Lane (from roadway)



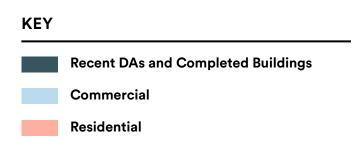




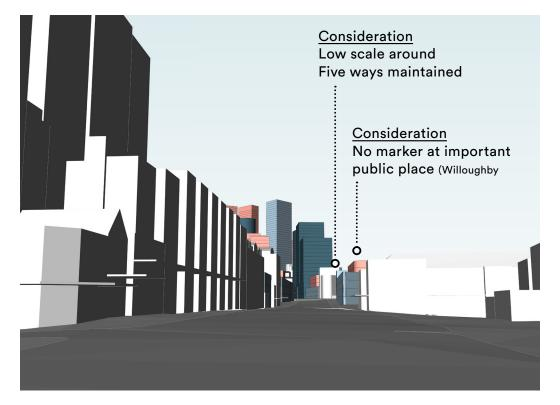
BASE CASE TEST 1 TEST 2

KEY PLAN

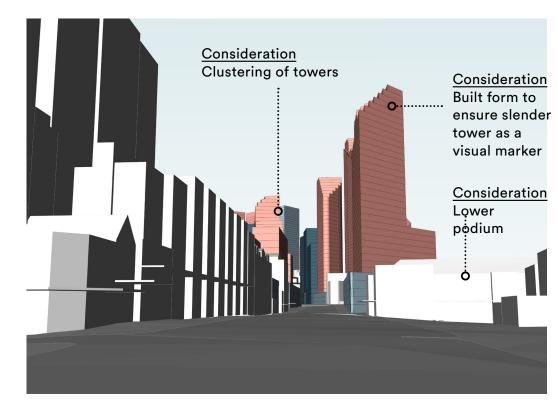




View of Pacific Highway at Rocklands Road (from roadway)



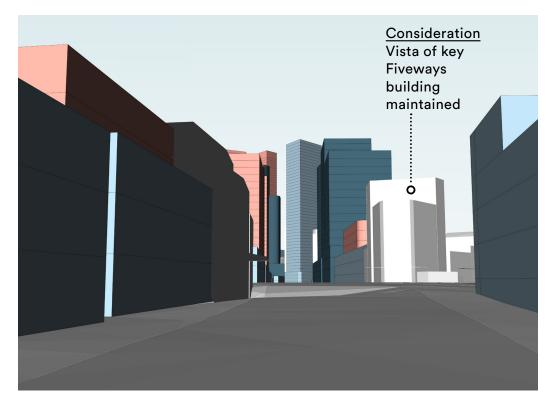


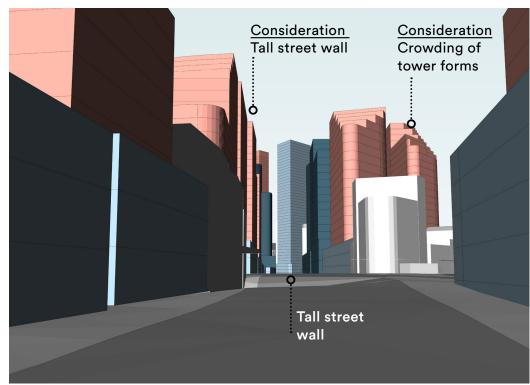



BASE CASE TEST 1 TEST 2



View from Pacific Highway at Alexander Street (from roadway)



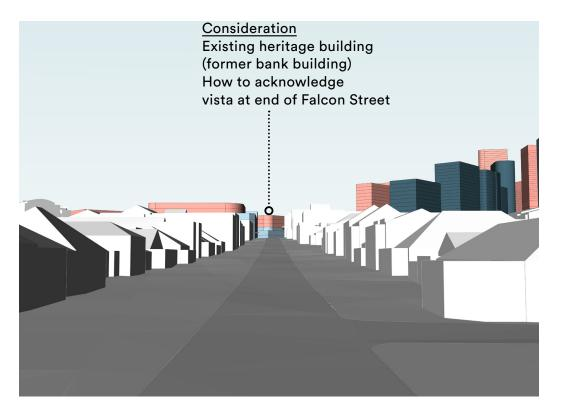


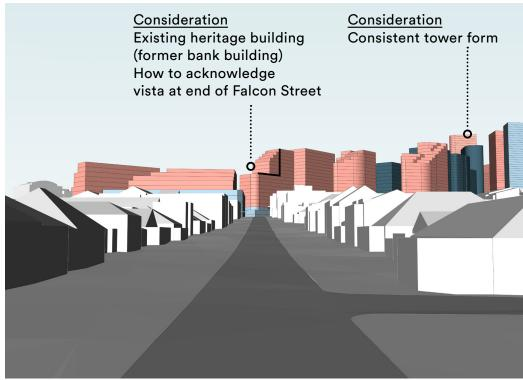


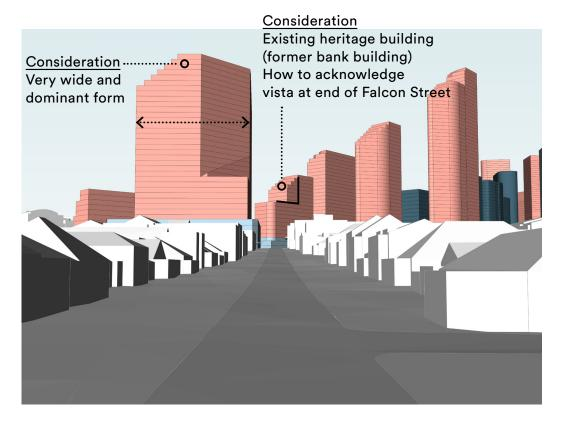
BASE CASE TEST 1 TEST 2



View from Falcon Street at Sophia Street (from roadway)







BASE CASE TEST 1 TEST 2

